

77 AC BLOOMINGTON-NORMAL FARM

IL Rt. 150 Bloomington-Normal IL 61701

For more information contact:

Mark Goodwin 1-815-741-2226 mgoodwin@bigfarms.com

Goodwin & Associates Real Estate, LLC is an AGENT of the SELLERS.





County:	McLean
Township:	Dry Grove
Gross Land Area:	77 Total Acres
Property Type:	Vacant farmland with Industrial Development Potential
Possible Uses:	Agricultural Production
Total Investment:	To be determined or Make offer
Productivity Index (PI):	The PI is 136
Buildings:	No Buildings
Utilities:	Utilities are near the site
Zoning:	Agriculture



77 acres can be annexed into the City of Bloomington where utilities are available. The 77 acres is in the area around the new Rivian Auto plant. Excellent road frontage on IL Rt. 150 & Rt. 9. Possible industrial development. Approved for up to 800 residential units.



LISTING DETAILS



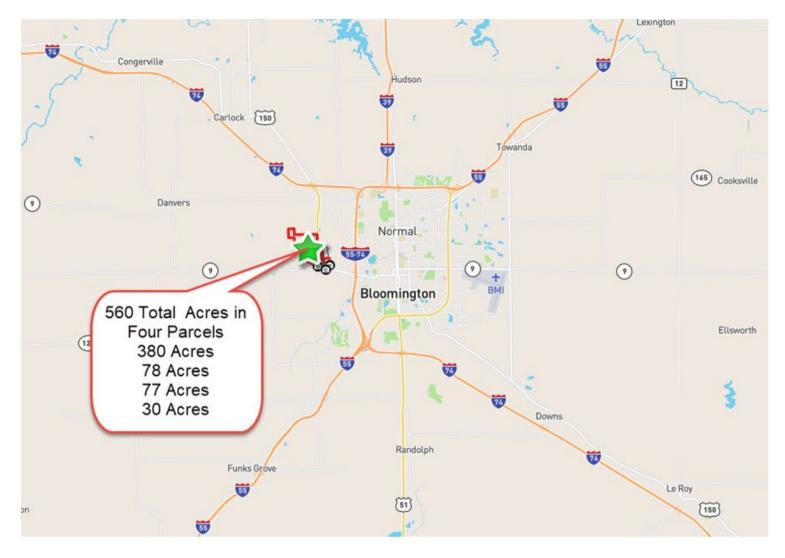
GENERAL INFORMATION Listing Name: 77 Acre Bloomington Development Site Tax ID Number/APN: 13-36-326-002 (77 Acres) McLean County Possible Uses: Apartments or Industrial Zoning: 77 Acre is annexed and zoned into Bloomington for possible 800 residential units. Industrial development is also a possibility. **AREA & LOCATION** School District: McLean County Unit School District 5 Location Description: Frontage on Rt. 9/Rt 150 and Old Peoria Ct. Site Description: 77 acres between two industrial buildings just south of the Rivian Electric truck automotive plant. The site is being farmed. Side of Street: North side of Rt. 9 **Highway Access:** Easy access to Interstate 74 and Interstate 55. Road Type: Asphalt **Property Visibility:** Excellent frontage on Rt. 150/9. Largest Nearby Street: Interstate I-55 is only 1.2 miles east. LAND RELATED Lot Frontage (Feet): 227 feet of frontage on Rt 150/Rt. 9 Approximately 76 tillable acres. **Tillable Acres:** Lot Depth: 889 feet at the north end of the farm and 669 feet at the south end of the farm. **Buildings:** No buildings Flood Plain or Wetlands: None known. **Topography:** Level to gently rolling. FSA Data: T 2489 McLean County FSA Office shows: 76.4 Cropland Acres Corn base acres 36.4 PLC Yield 151 Soybean base acres 36.4 PLC Yield 46 The PI for this farm is 135. The primary soils are: Soil Type: Catlin silt loam (171B2) Sable silty clay loam (68A) Ipava silt loam (43A) Available Utilities: All utilities are available at the site from the City of Bloomington. **FINANCIALS** Finance Data Year: The 2022 taxes paid in 2023. Real Estate Taxes: \$3,613 is the total real-estate tax bill for this 77 acre parcel. **Investment Amount:** Pricing has not been determined. Owner considering offers. LOCATION 601 N. Clinton St Address: Bloomington, IL 61701

McLean County Illinois



County:

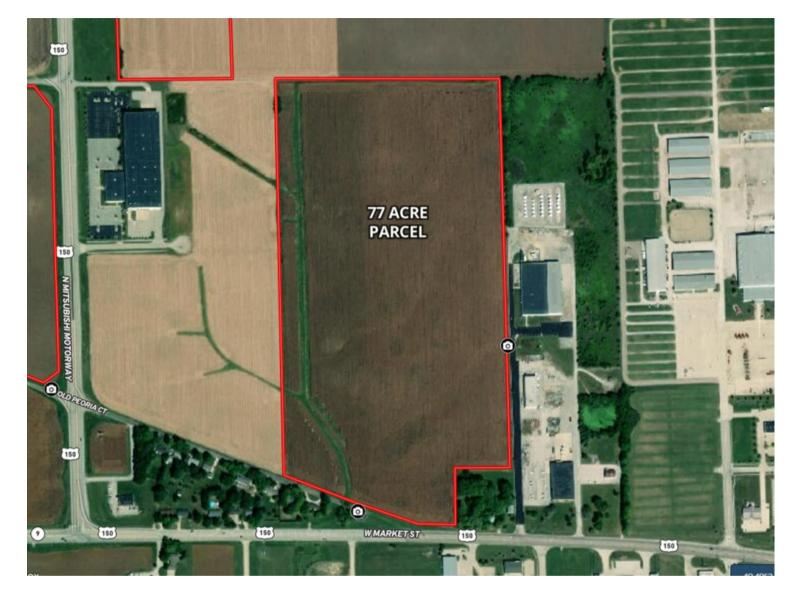
LOCATION MAP OF 560 ACRE IN MCLEAN COUNTY





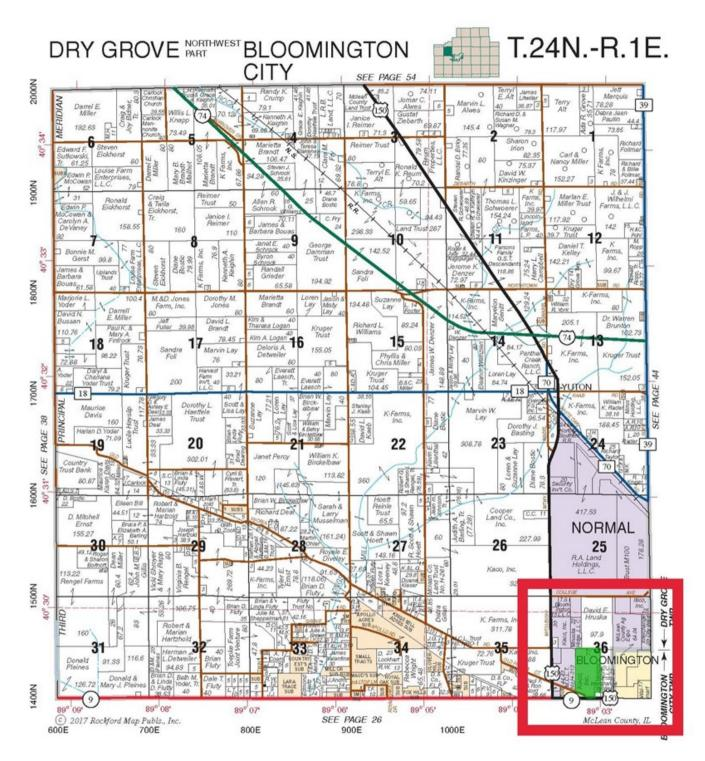


AERIAL MAP OF 77 ACRES





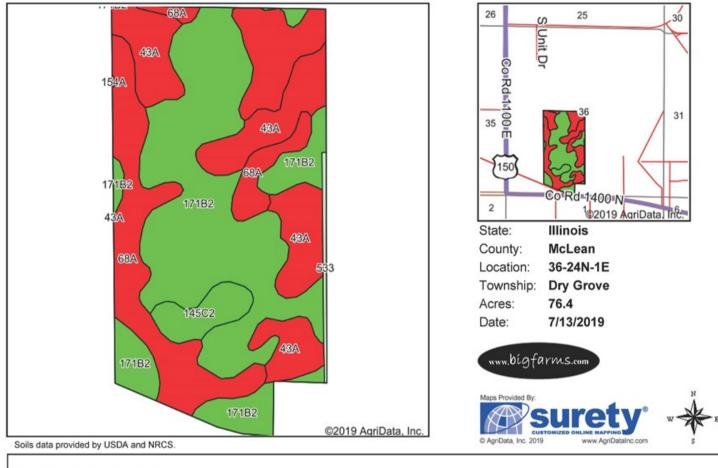
PLAT MAP OF 30 ACRES IN MCLEAN COUNTY



Plat Map reprinted with permission of Rockford Map Publishers, Inc.



77 ACRE SOIL MAP, BLOOMINGTON, IL



Area Sym	bol: IL113. Soil Area Version: 14						
Code	Soil Description	Acres	Percent of field	II. State Productivity Index Legend	Corn Bu/A	Soybeans Bu/A	Crop productivity index for optimum management
**171B2	Catlin silt loam, 2 to 5 percent slopes, eroded	36.11	47.3%		**178	**56	**131
68A	Sable silty clay loam, 0 to 2 percent slopes	20.43	26.7%		192	63	143
43A	Ipava silt loam, 0 to 2 percent slopes	16.08	21.0%		191	62	142
**145C2	Saybrook silt loam, 5 to 10 percent slopes, eroded	3.08	4.0%		**166	**53	**123
533	Urban land	0.70	0.9%				
	Weighted Average					58.5	135

Table: Optimum Crop Productivity Ratings for Illinois Soil by K.R. Olson and J.M. Lang, Office of Research, ACES, University of Illinois at Champaign-Urbana. Version: 1/2/2012 Amended Table S2 B811



77 Ac Bloomington-Normal Farm IL Rt. 150 Bloomington-Normal IL 61701



FSA MAP OF 77 ACRES

I 150 Dry Grove STANIE ON 36-24N-1E N Ni 33 Co Rd 1400 N o.Rd=1400-N=E=1400-North Market Rd W-Market Co:Rd 1400 N 150 Map Center: 40° 29' 39.93, -89° 3' 15.21 Oft 837ft 1673ft www.bigfarms.com 36-24N-1E McLean County **Surety** Illinois 7/13/2019

Aerial Map



MARK GOODWIN PROFESSIONAL BIOGRAPHY

Goodwin & Associates Real Estate, LLC is an experienced Illinois land brokerage firm located in Shorewood, Illinois. We specialize in vacant land sales including farmland and commercial/residential development land. Managing Illinois Land Broker and owner, Mark Goodwin, has extensive background in both agriculture and Real Estate, which provides him the knowledge to effectively negotiate and close transactions.

Since 1996, Mark Goodwin has successfully provided brokerage services to landowners throughout the Midwest earning him the title of Accredited Land Consultant, (ALC) designated by the Realtors Land Institute. Throughout his life experiences Mark has acquired a unique background of understanding both the agricultural side of land sales as well as the development side and has made numerous valuable contacts with land owners, brokers and developers. Mark was awarded Illinois Land Broker of the Year in 2011 by the Illinois RLI Chapter.



www.bigfarms.com

AGENCY DISCLOSURE

Goodwin & Associates Real Estate, LLC has previously entered into an agreement with a client to provide certain real estate Illinois brokerage services through a Broker Associate who acts as that client's designated agent. As a result, **Broker Associate will not be acting as your agent but as agent of the seller**.

DISCLAIMER

These materials were prepared by Goodwin & Associates Real Estate, LLC, and contain selected information pertaining to the Property, and do not purport to be all-inclusive or to contain all of the information which prospective investors or users may desire. Additional information and an opportunity to inspect the Property will be made available upon request. Neither the Owner nor Goodwin & Associates Real Estate, LLC, nor any of their respective directors, officers, employees, shareholders or affiliates have made any representation or warranty, express or implied, as to the accuracy or completeness of this Presentation of any of its contents, and no legal commitment or obligation shall arise by reason of the Presentation or its contents. While we obtained the information above from sources we believe to be reliable, we have not verified the occupancy and make no guaranty, warranty or representation about it. It is submitted subject to the possibility of errors, corrections, change of price, or withdrawal without notice. If we have included projections, opinions, assumptions, or estimates they are for the purpose of example only, and may not represent current or future performance of the property. You, your tax, and legal advisers should conduct your own investigations of the property and the transaction.

