

# 80 AC NEW LENOX TWP FARM

22522 S Cedar Road New Lenox IL 60451

#### For more information contact:

Mark Goodwin 1-815-741-2226 mgoodwin@bigfarms.com

Goodwin & Associates Real Estate, LLC is an AGENT of the SELLERS.





County: Will

Township: New Lenox Gross Land Area: 79.59

Property Type: Agricultural Farmland

Possible Uses: Agricultural Production, Possible Development

 Total Investment:
 \$3,581,550.00

 Unit Price:
 \$45,000 per Acre

Productivity Index (PI): 125.8

Buildings: No Buildings

Zoning: A-1, Agriculture



Beautiful flat 80 acres just south of Laraway road in New Lenox. Frontage on S. Cedar road. Great visibility for your residential development project. Metra station approximately 1 mile NE of the site. New Lenox Grade Schools and Lincoln-Way High School.

The south side of New Lenox, IL presents an excellent opportunity for residential development, offering a desirable blend of open space, strong community appeal, and convenient access to major transportation routes like I-80 and I-355. With top-rated schools, expanding local amenities, and a growing demand for new housing, this area is ideal for families and developers alike. Its proximity to parks, shopping, and the historic downtown district enhances its appeal as a vibrant and livable residential destination.



# www.bigfarms.com

#### LISTING DETAILS

**GENERAL INFORMATION** 

Listing Name: 80 AC New Lenox Twp Farm Tax ID Number/APN: 15-08-33-200-002-0000

Possible Uses: Continued Agricultural Use, Possible Development

**Zoning:** Currently Zoned A-1, Agriculture

**AREA & LOCATION** 

School District: New Lenox SD 122 (P-8)

Lincoln Way CHSD 210 (9-12)

**Location Description:** This property is located on the west side of S Cedar Road, just south of the E Laraway Road

intersection, in New Lenox, IL.

Site Description: This rectangular-shaped parcel runs east-west lengthwise, with the east property line having

frontage on S Cedar Road. There are no trees and the property backs up to a residential

neighborhood.

Side of Street: This property is located on the west side of S Cedar Road.

**Highway Access:** Route 30 is located about 2.5 miles to the north.

Route 45 is located about 5 miles to the east. Route 52 is located about 6.3 miles o the west. I-80 is located about 4.5 miles to the north.

Road Type: All surrounding roads are of blacktop/asphalt construction.

Legal Description: S1/2 NE1/4 OF SECTION 33, TOWNSHIP 35 NORTH, 11 EAST, WILL COUNTY, ILLINOIS

**Property Visibility:** This property is visible from S Cedar Road.

Largest Nearby Street: W Laraway Road

**Transportation:** The New Lenox Metra Train Station is located just 1 mile to the northeast.

Chicago Midway Airport is located about 36 miles to the north. Chicago O'Hare Airport is located about 45 miles to the north.

**LAND RELATED** 

**Lot Frontage (Feet):** There is approximately 1,321 square feet of frontage on S Cedar Road.

**Tillable Acres:** There are approximately 77.1 tillable acres.

**Lot Depth:** The farm is a typical quarter mile wide and half a mile deep.

**Buildings:** Old vacant farmhouse is on the property.

**Zoning Description:** Currently Zoned: A-1, Agriculture

Flood Plain or Wetlands: Please see the FEMA Report and Wetland Map that is included, provided by Surety Maps.

**Topography:** Please see the topographical maps that are included, provided by Surety Maps.

**FSA Data:** FSA Map is included with this brochure.

Soil Type: 43.5% Ashkum silty clay loam, 0 to 2 percent slopes (232A)

33.2% Elliott silt loam, 0 to 2 percent slopes (146A) 19.4% Elliott silt loam, 2 to 4 percent slopes (146B)

For more information, please see the Soil Map that is included, provided by Surety Maps.

Available Utilities: Would be available from the village of New Lenox.

**FINANCIALS** 

Finance Data Year: 2023 Tax Year, Payable 2024

Real Estate Taxes: \$6,935.96

Investment Amount: Asking price is \$45,000 per acre for a total investment of \$3,581,550.

**LOCATION** 

Address: 22522 S Cedar Road, New Lenox, IL, 60451

www.bigfarms.com

County: Will County, IL





## **PROPERTY NOTES**

New Lenox, IL Demographics - Census Reporter

Village of New Lenox, IL - What's New

Village of New Lenox, IL - Community Redevelopment

Village of New Lenox, IL - Comprehensive Plan (PDF)

Village of New Lenox, IL - Zoning Map (PDF)





## PROPERTY MAP





# www.bigfarms.com

## **PLAT MAP**



40

Plat Map reprinted with permission of Rockford Map Publishers, Inc.





## **FSA AERIAL MAP**

## **Aerial Map**

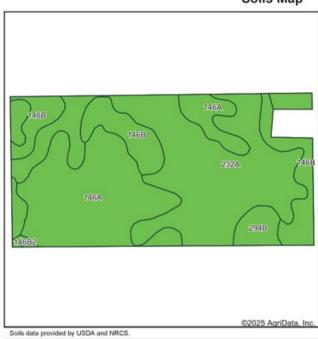


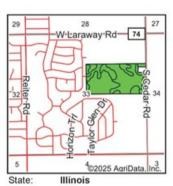




#### SOIL MAP

#### Soils Map





County: Will Location: 33-35N-11E Township: **New Lenox** Acres: 77.1



Date:



5/1/2025



Code	Soil Description	Acres	Percent of field	II. State Productivity Index Legend	Corn Bu/A	Soybeans Bu/A	Crop productivity index for optimum management	
**232A	Ashkum silty clay loam, 0 to 2 percent slopes	33.59	43.5%		**170	**56	**1:	
146A	Elliott silt loam, 0 to 2 percent slopes	25.62	33.2%		168	55	125	
**146B	Elliott silt loam, 2 to 4 percent slopes	14.95	19.4%		**166	**54	**124	
**294B	Symerton silt loam, 2 to 5 percent slopes	2.66	3.5%		**177	**55	**130	
**146B2	Elliott silty clay loam, 2 to 4 percent slopes, eroded	0.28	0.4%		**158	**51	**118	
	•			Weighted Average	168.8	55.2	125.8	

Table: Optimum Crop Productivity Ratings for Illinois Soil EFOTG are sourced from Bulletin 811 calculated Map Unit Base Yield Indices, and adjusted (Adj) for slope, erosion, flooding, and surface texture. Publication Date: 01-28-2025
Crop yields and productivity (8811 EFOTG) are maintained at the following USDA web site: 2023 Illinois Soil Productivity and Yield Indices: https://efotgs.ce.gov.usda.gov/#istate/IL/documents/section=28/older=528099
\*\* Base indexes from Bulletin 811 adjusted for slope, erosion, flooding, and surface texture according to the II. Soils EFOTG

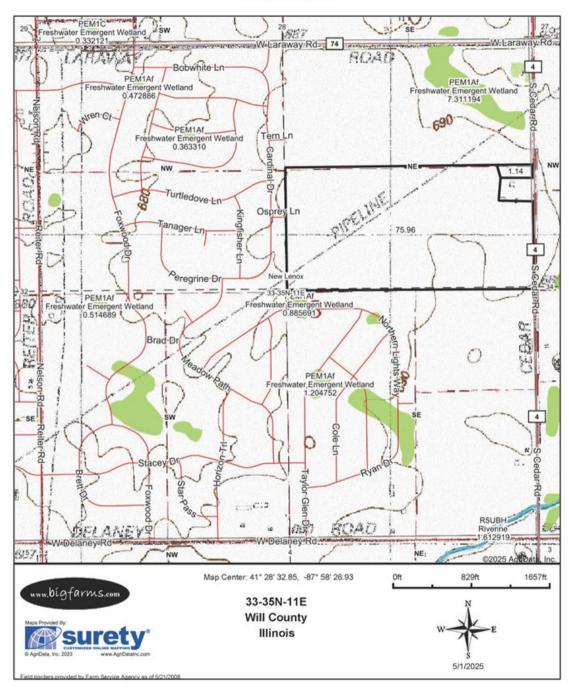
Soils data provided by USDA and NRCS. Soils data provided by University of Illinois at Champaign-Urbana.





#### **TOPO MAP**

# **Topography Map**







# TOPO CONTOURS MAP

## **Topography Contours**

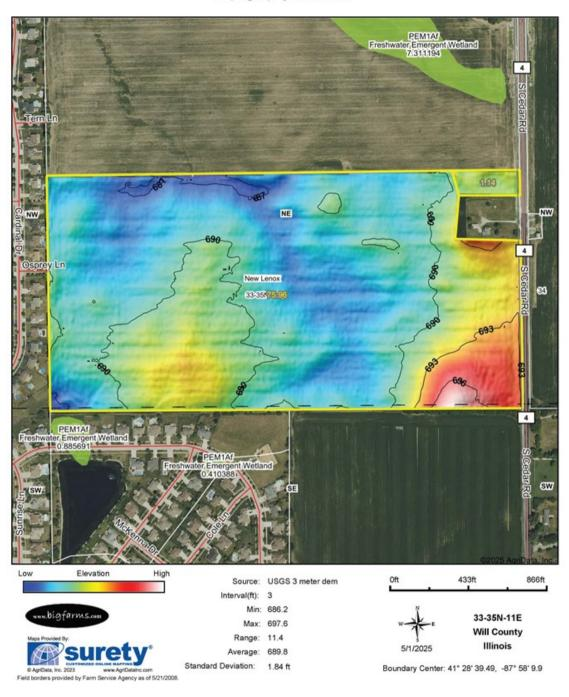






## TOPO HILLSHADE MAP

## **Topography Hillshade**







## WETLAND MAP

#### Wetlands Map



Data Source: National Wetlands Inventory website. U.S. Dol, Fish and Wildlife Service, Washington, D.C. http://www.fws.gov/wetlands/

Field borders provided by Farm Service Agency as of 5/21/2008.





## **FEMA REPORT**

## FEMA Report



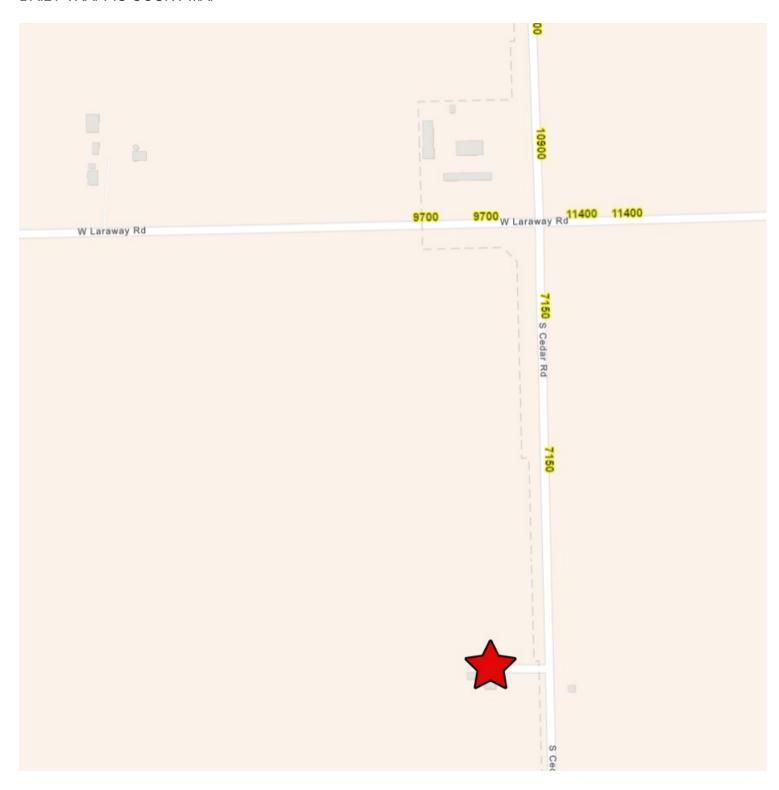
		Number 170695		County		NFIP Participation  Regular  Regular		Acres 77.03 0.07	
Map Change			Date		Case No.			Acres	Percent
No		-						0	0%
Zone	SubType				Description			Acres	Percent
Х	AREA OF MINIMAL FLOOD HAZARD				Outside 500-year Floodplain			73.07	94.8%
A				100-year Floodplain			4.03	5.2%	
	83			9/3			Total	77.10	100%
Panel				Effective Date			Acres	Percent	
17197C0305G				2/15/2019			77.10	100%	
			_				Total	77.10	100%

Flood related information provided by FEMA





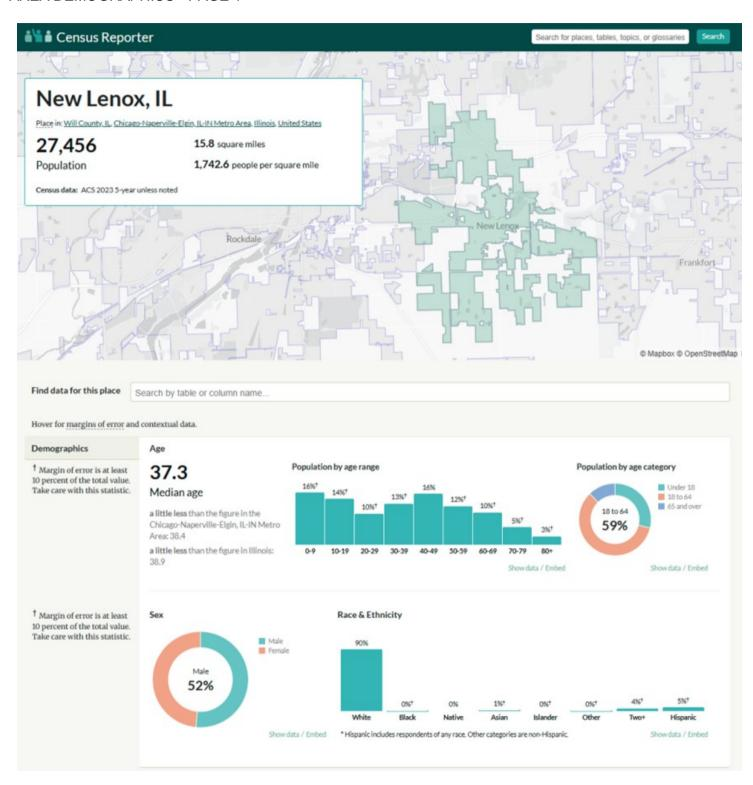
# DAILY TRAFFIC COUNT MAP







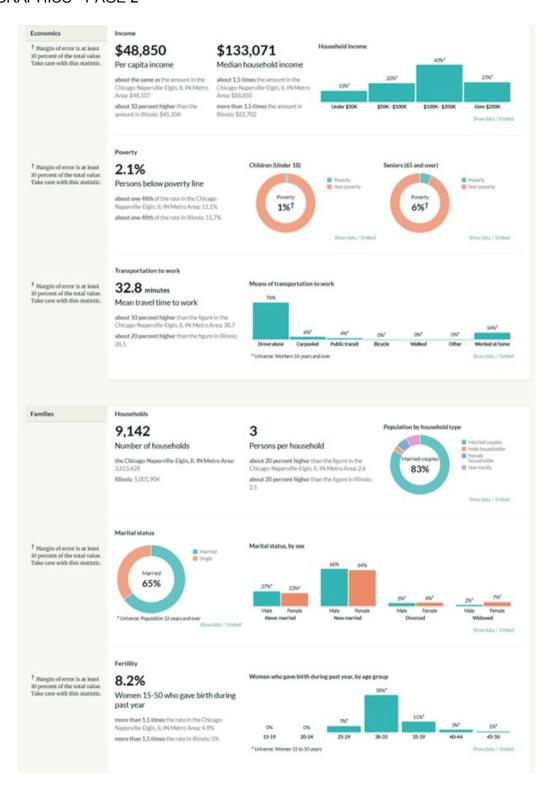
#### AREA DEMOGRAPHICS - PAGE 1







#### AREA DEMOGRAPHICS - PAGE 2







## AREA DEMOGRAPHICS - PAGE 3







#### MARK GOODWIN PROFESSIONAL BIOGRAPHY

Goodwin & Associates Real Estate, LLC is an experienced Illinois land brokerage firm located in Shorewood, Illinois. We specialize in vacant land sales including farmland and commercial/residential development land. Managing Illinois Land Broker and owner, Mark Goodwin, has extensive background in both agriculture and Real Estate, which provides him the knowledge to effectively negotiate and close transactions.

Since 1996, Mark Goodwin has successfully provided brokerage services to landowners throughout the Midwest earning him the title of Accredited Land Consultant, (ALC) designated by the Realtors Land Institute. Throughout his life experiences Mark has acquired a unique background of understanding both the agricultural side of land sales as well as the development side and has made numerous valuable contacts with land owners, brokers and developers. Mark was awarded Illinois Land Broker of the Year in 2011 by the Illinois RLI Chapter.



#### AGENCY DISCLOSURE

Goodwin & Associates Real Estate, LLC has previously entered into an agreement with a client to provide certain real estate Illinois brokerage services through a Broker Associate who acts as that client's designated agent. As a result, **Broker Associate will not be acting as your agent but as agent of the seller**.

#### **DISCLAIMER**

These materials were prepared by Goodwin & Associates Real Estate, LLC, and contain selected information pertaining to the Property, and do not purport to be all-inclusive or to contain all of the information which prospective investors or users may desire. Additional information and an opportunity to inspect the Property will be made available upon request. Neither the Owner nor Goodwin & Associates Real Estate, LLC, nor any of their respective directors, officers, employees, shareholders or affiliates have made any representation or warranty, express or implied, as to the accuracy or completeness of this Presentation of any of its contents, and no legal commitment or obligation shall arise by reason of the Presentation or its contents. While we obtained the information above from sources we believe to be reliable, we have not verified the occupancy and make no guaranty, warranty or representation about it. It is submitted subject to the possibility of errors, corrections, change of price, or withdrawal without notice. If we have included projections, opinions, assumptions, or estimates they are for the purpose of example only, and may not represent current or future performance of the property. You, your tax, and legal advisers should conduct your own investigations of the property and the transaction.

