

### 135 ACRE BLACK ROAD FARM

25920 Black Rd. Shorewood IL 60404

#### For more information contact:

Mark Goodwin 1-815-741-2226 mgoodwin@bigfarms.com

Goodwin & Associates Real Estate, LLC is an AGENT of the SELLERS.





County: Will
Township: Troy
Gross Land Area: 135 Acres

Property Type: Vacant Farm Land

Possible Uses: Agricultural Production/Future Development

Total Investment: \$2,011,500.00 Additional 10 Acres with home \$350,000.00

**Unit Price:** \$14,900.00 per acre

Productivity Index (PI): 132.4

Buildings: No Buildings on this Parcel



135 acres of high quality farmland on Black road just north and west of Shorewood Towne Center. Only 6.5 miles to I-80 interchange and 3.5 miles to the I-55 Interchange. Water and sewer are available from the Village of Shorewood. The Village of Shorewood comprehensive plan allows for residential development and provides a major gateway feature just west of the property. (see the Comprehensive maps in the brochure. This is a great site on Black road, with excellent visibility.





#### LISTING DETAILS

**GENERAL INFORMATION** 

**Listing Name:** 135 Acre Black Road Farm

**Tax ID Number/APN:** 05-06-07-200-004-0000 for the full 148 Acres

Possible Uses: This property can is currently agriculture, but in the Village of Shorewood's Comprehensive plan it

can be residential.

Zoning: Agricultural

**AREA & LOCATION** 

School District: Troy Community Consolidated School District 30C

Joliet High School District 204

Site Description: This 135 Acre Parcel is relatively flat with great visibility from Black road and some visibility from

County Line Road.

Side of Street: This 135 acre property is located on the south side of Black Road 3300 feet from County Line

Road.

Highway Access: The I-80 interchange is 6.5 miles to the south and west off of Ridge Road. I-55 interchange is 3.5

miles to the south and east off of Rt. 52/Jefferson Road.

Road Type: Black road is asphalt construction.

**Property Visibility:** This property has visibility from Black road and County Line road with frontage on Black Road.

This 135 acre parcel sits on Black road with County line 3300 feet to the west and River Road is 1.2

miles to the east.

**Transportation:** The Joliet Metra station is 9.6 miles from this property. The I-80 interchange is 6.5 miles to the

south and west off of Ridge Road. I-55 interchange is 3.5 miles to the south and east off of Rt.

52/Jefferson Road.

**LAND RELATED** 

**Largest Nearby Street:** 

Lot Frontage (Feet): This property has 1300 feet of Black Road frontage.

Tillable Acres: There are 135 tillable acres on this parcel.

**Lot Depth:** the property is 2587 feet deep from north to south and 2650 feet from east to west.

**Buildings:** There are not any buildings on this parcel, but there is a house and buildings with an additional 10

acres adjacent to the property that is being sold for \$350,000.00

**Zoning Description:** This property is zoned agricultural

Flood Plain or Wetlands: There are not any wetlands or FEMA flood zones on this property.

**Topography:** This 135 acre property is relatively flat. The contours can be seen in the topography map and

contours map included in the brochure.

Soil Type: Symerton Silt Loam (294B)

Elpaso Silty Clay Loam (256A) Ashkum Silty Clay Loam (232A)

Available Utilities: Natural gas ad electric are available through local utilities and water and sewer are available from

the Village of Shorewood.

**FINANCIALS** 

Finance Data Year: 2019 taxes paid in 2020

**Real Estate Taxes:** Tax bill for entire 145 acres with ranch house is \$12,337.52.

**Investment Amount:** Ownership is offering this property for \$14,900.00 per acre for a total investment of \$2,011,500.00.

There is an adjacent 10 acre parcel that has a house and additional building that is available for

\$350,000.00

**LOCATION** 

Address: 25920 W. Black Road Shorewood, IL 60404

County: Will County



Mark Goodwin Phone: 815-741-2226 mgoodwin@bigfarms.com

Page 2 of 20





## AREA ROADS MAP FOR 135 ACRE BLACK ROAD FARM TROY TOWNSHIP, WILL COUNTY, SHOREWOOD, IL







### AREA MAP FOR 135 ACRE BLACK ROAD FARM TROY TOWNSHIP, WILL COUNTY, SHOREWOOD, IL







# DEMOGRAPHIC RADIUS MAP FOR 135 ACRE BLACK ROAD FARM TROY TOWNSHIP, WILL COUNTY, SHOREWOOD, IL



POPULATION	1 MILE	3 MILES	5 MILES	
TOTAL POPULATION	5,504	46,513	88,064	
MEDIAN AGE	31.5	32.9	33.9	
MEDIAN AGE (MALE)	31.4	32.6	33.4	
MEDIAN AGE (FEMALE)	31.8	33.4	34.3	
HOUSEHOLDS & INCOME	1 MILE	3 MILES	5 MILES	
TOTAL HOUSEHOLDS	1,718	14,009	27,289	
# OF PERSONS PER HH	3.2	3.3	3.2	
AVERAGE HH INCOME	\$86,204	\$92,555	\$91,450	
AVERAGE HOUSE VALUE	\$248,857	\$244,402	\$248,573	



Demographic data derived from 2010 US Census



### FEMA REPORT FOR 135 ACRE BLACK ROAD FARM TROY TOWNSHIP, WILL COUNTY, SHOREWOOD, IL

### **FEMA Report**



Panel	Effective Date	Acres	Percent
17197C0140G	2/15/2019	134.06	100%
	Total	134.06	100%
			300



Mark Goodwin Phone: 815-741-2226 mgoodwin@bigfarms.com

Outside 500-year Floodplain

134.06

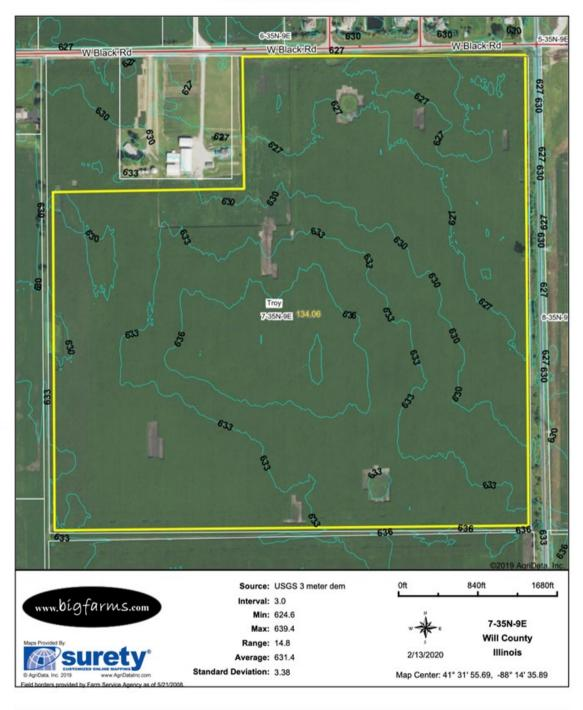
Total

100% 134.06 100%



CONTOURS MAP FOR 135 ACRE BLACK ROAD FARM TROY TOWNSHIP, WILL COUNTY, SHOREWOOD, IL

#### **Topography Contours**







TOPOGRAPHY MAP FOR 135 ACRE BLACK ROAD FARM TROY TOWNSHIP, WILL COUNTY, SHOREWOOD, IL

# **Topography Map** 134.06 7-35N-9E 8-35N-9E 6.33 map center: 41° 31' 55.69, -88° 14' 35.89 Oft 840ft 1680ft ww.bigfarms.c 7-35N-9E Will County Illinois 2/13/2020





### SOIL TEST RESULTS 135 ACRE BLACK ROAD FARM TROY TWP., WILL COUNTY, SHOREWOOD, IL



Soil Test Results

Location: Non-Registered

Customer: Fecht, Mark

Dates: 2019-04-10

Farm: All

Field: Craughwell

Acres: Sub-Field:

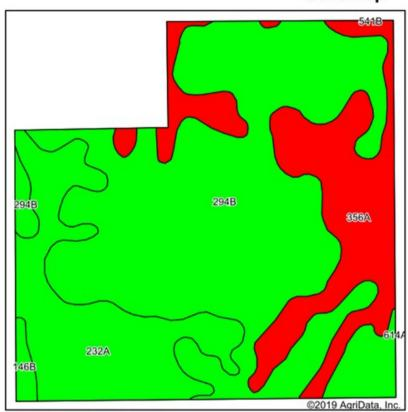
1	D	pН	P (lb/ac)	K (lb/ac)	om	CEC	bpH	Ca (lb/ac)	Mg (lb/ac)	S (lb/ac)	B (lb/ac)	Cu (lb/ac)	Zn (lb/ac)	Mn (lb/ac)	Fe (lb/ac)	PerCa	PerK	PerMg	PerH
A	/g.	5.8	74	339	3.2	22.4	6.4	5160	931	17	1.7	2.1	1.8	13	168	56.1	2.0	17.2	26.9

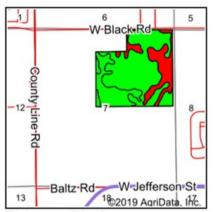




### SOIL MAP FOR 135 ACRE BLACK ROAD FARM TROY TOWNSHIP, WILL COUNTY, SHOREWOOD, IL

### Soils Map





State: Illinois County: Will Location: 7-35N-9E Township: Troy Acres: 134.06 Date: 2/13/2020







Soils data provided t	y USDA and	NRCS.
-----------------------	------------	-------

	mbol: IL197, Soil Area Version: 14 Soil Description	Acres	Percent of field	II. State Productivity Index Legend		Soybeans Bu/A	Crop productivity index for optimum management
**294B	Symerton silt loam, 2 to 5 percent slopes	79.23	59.1%		**177	**55	**130
356A	Elpaso silty clay loam, 0 to 2 percent slopes	27.88	20.8%		195	63	144
232A	Ashkum silty clay loam, 0 to 2 percent slopes	25.59	19.1%		170	56	127
**146B	Elliott silt loam, 2 to 4 percent slopes	1.36	1.0%		**166	**54	**124
			179.3	56.8	132.3		

Table: Optimum Crop Productivity Ratings for Illinois Soil by K.R. Olson and J.M. Lang, Office of Research, ACES, University of Illinois at Champaign-Urbana. Version: 1/2/2012 Amended Table S2 B811

Crop yields and productivity indices for optimum management (B811) are maintained at the following NRES web site: <a href="http://soilproductivity.nres.illinois.edu/">http://soilproductivity.nres.illinois.edu/</a>
\*\*Indexes adjusted for slope and erosion according to Bulletin 811 Table S3
\*c: Using Capabilities Class Dominant Condition Aggregation Method
Soils data provided by USDA and NRCS. Soils data provided by University of Illinois at Champaign-Urbana.





3D NORTH TO SOUTH AERIAL MAP FOR 135 ACRE BLACK ROAD FARM TROY TOWNSHIP, WILL COUNTY, SHOREWOOD, IL







### AERIAL MAP FOR 135 ACRE BLACK ROAD FARM TROY TOWNSHIP, WILL COUNTY, SHOREWOOD, IL

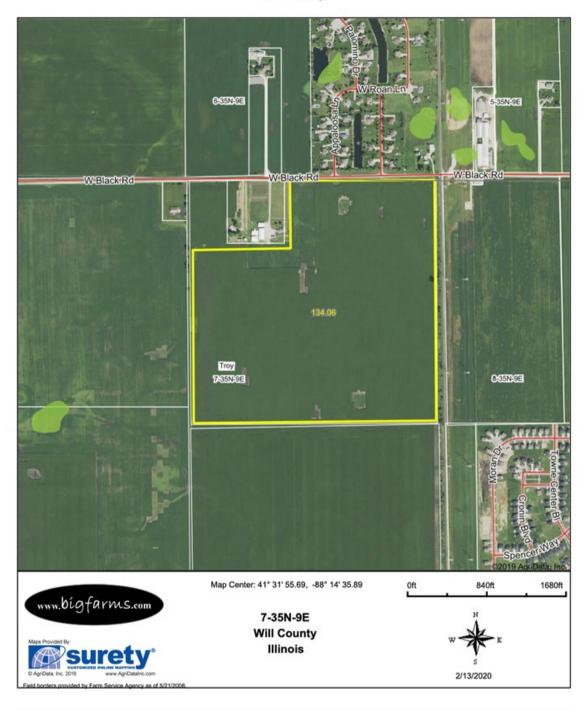






### FSA MAP FOR 135 ACRE BLACK ROAD FARM TROY TOWNSHIP, WILL COUNTY, SHOREWOOD, IL

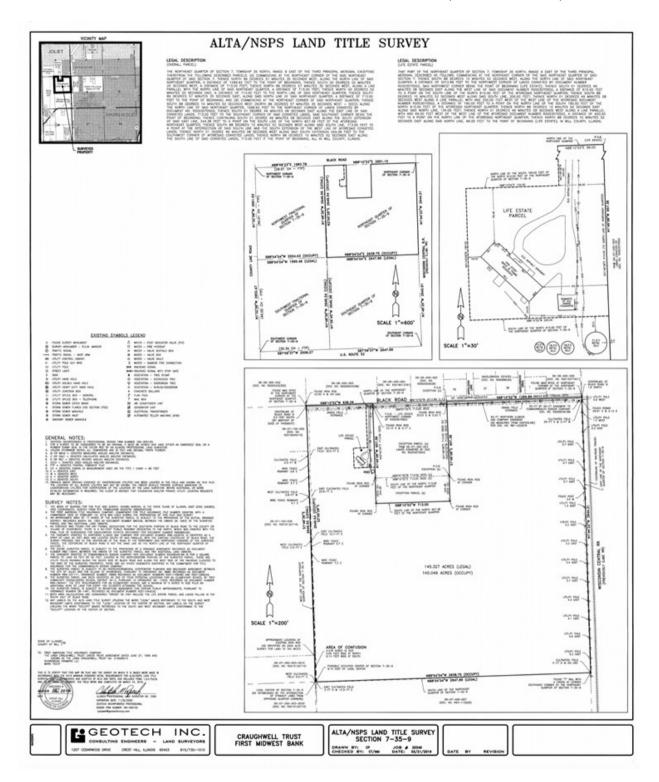
#### **Aerial Map**







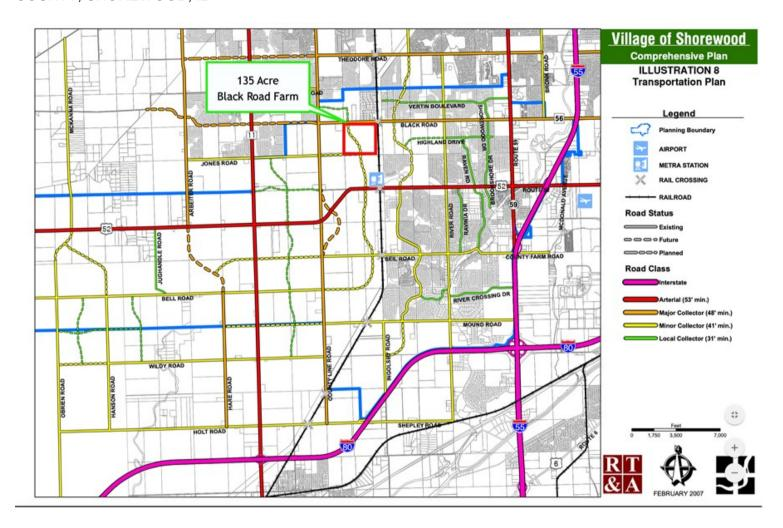
#### LAND SURVEY FOR 135 ACRE BLACK ROAD FARM TROY TOWNSHIP, WILL COUNTY, SHOREWOOD, IL







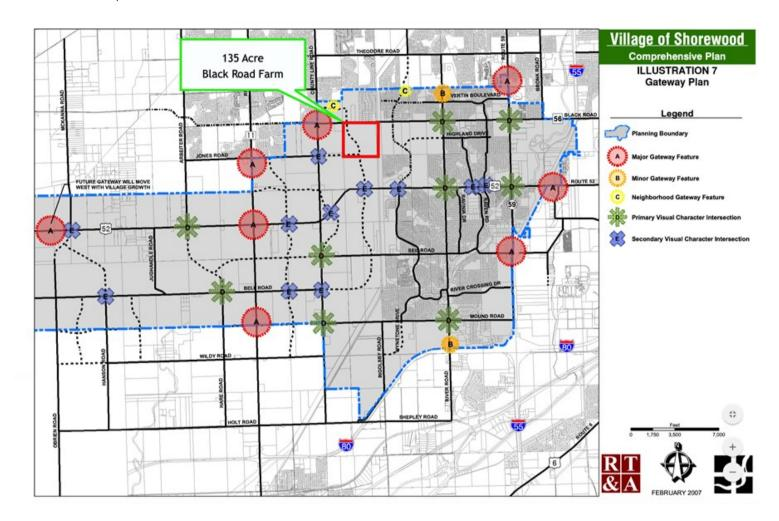
# SHOREWOOD COMPREHENSIVE TRANSPORTATION MAP FOR 135 ACRE BLACK ROAD FARM, WILL COUNTY, SHOREWOOD, IL







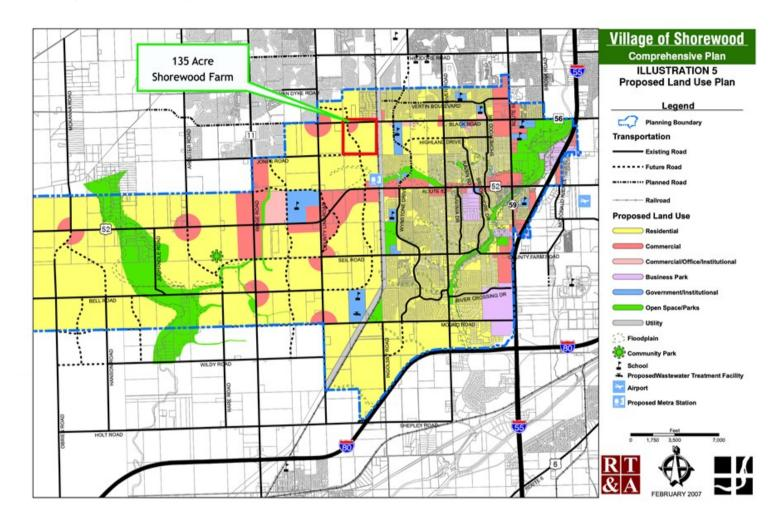
# SHOREWOOD COMPREHENSIVE GATEWAY MAP FOR 135 ACRE BLACK ROAD FARM, WILL COUNTY, SHOREWOOD, IL







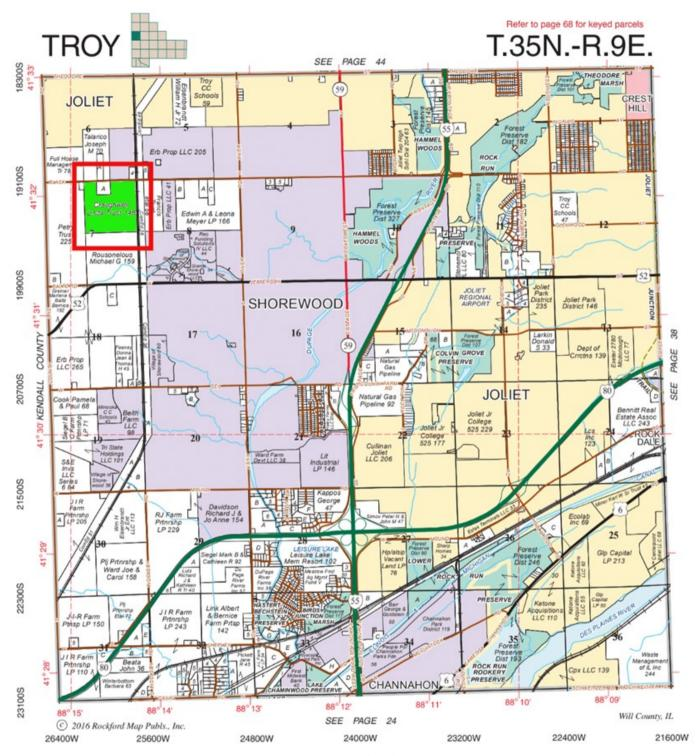
# SHOREWOOD COMPREHENSIVE MAP FOR 135 ACRE BLACK ROAD FARM TROY TOWNSHIP, WILL COUNTY, SHOREWOOD, IL







### PLAT MAP FOR 135 ACRE BLACK ROAD FARM TROY TOWNSHIP, WILL COUNTY, SHOREWOOD, IL



Plat Map reprinted with permission of Rockford Map Publishers, Inc.





#### MARK GOODWIN PROFESSIONAL BIOGRAPHY

Goodwin & Associates Real Estate, LLC is an experienced Illinois land brokerage firm located in Shorewood, Illinois. We specialize in vacant land sales including farmland and commercial/residential development land. Managing Illinois Land Broker and owner, Mark Goodwin, has extensive background in both agriculture and Real Estate, which provides him the knowledge to effectively negotiate and close transactions.

Since 1996, Mark Goodwin has successfully provided brokerage services to landowners throughout the Midwest earning him the title of Accredited Land Consultant, (ALC) designated by the Realtors Land Institute. Throughout his life experiences Mark has acquired a unique background of understanding both the agricultural side of land sales as well as the development side and has made numerous valuable contacts with land owners, brokers and developers. Mark was awarded Illinois Land Broker of the Year in 2011 by the Illinois RLI Chapter.



#### AGENCY DISCLOSURE

Goodwin & Associates Real Estate, LLC has previously entered into an agreement with a client to provide certain real estate Illinois brokerage services through a Broker Associate who acts as that client's designated agent. As a result, **Broker Associate will not be acting as your agent but as agent of the seller**.

#### **DISCLAIMER**

These materials were prepared by Goodwin & Associates Real Estate, LLC, and contain selected information pertaining to the Property, and do not purport to be all-inclusive or to contain all of the information which prospective investors or users may desire. Additional information and an opportunity to inspect the Property will be made available upon request. Neither the Owner nor Goodwin & Associates Real Estate, LLC, nor any of their respective directors, officers, employees, shareholders or affiliates have made any representation or warranty, express or implied, as to the accuracy or completeness of this Presentation of any of its contents, and no legal commitment or obligation shall arise by reason of the Presentation or its contents. While we obtained the information above from sources we believe to be reliable, we have not verified the occupancy and make no guaranty, warranty or representation about it. It is submitted subject to the possibility of errors, corrections, change of price, or withdrawal without notice. If we have included projections, opinions, assumptions, or estimates they are for the purpose of example only, and may not represent current or future performance of the property. You, your tax, and legal advisers should conduct your own investigations of the property and the transaction.

