

35 AC QUIGLEY DEVELOPMENT SITE

14426 W. Peotone Rd Manhattan IL 60442

For more information contact:

Douglas W. Deininger, ALC 1-815-439-9245 doug@deininger-land.com

Goodwin & Associates Real Estate 1-815-741-2226 mgoodwin@bigfarms.com

Goodwin & Associates Real Estate, LLC is an AGENT of the SELLERS.



County: Will
Township: Wilton
Gross Land Area: 35 Acres

Property Type: Vacant farmland with Development Potential

Possible Uses: Currently production agriculture

Total Investment: \$875,000

Unit Price:\$25,000 per acreProductivity Index (PI):PI Index is 124.1Buildings:No BuildingsZoning:Agriculture





35 Acres at the corner of Cedar Road and Wilmington - Peotone Road. Future commercial development corner, with great exposure for any type of business. This property is located on the Wilmington - Peotone Road truck route between Interstate 57 and the south end of the Joliet Intermodal facility on Rt. 53 at Wilmington, Illinois.



35 Ac Quigley Development Site

14426 W. Peotone Rd Manhattan IL 60442



LISTING DETAILS

GENERAL INFORMATION

Listing Name: 35 Acres Quigley Development Site

Tax ID Number/APN:13-19-21-400-005-0000Possible Uses:Commercial Development

Zoning: Agriculture

AREA & LOCATION

School District: Peotone School District 207U

Location Description: NW corner of Cedar road and Wilmington - Peotone road.

Site Description: Gently rolling farmland

Side of Street: NW corner of Cedar road & Wilmington Peotone road.

Highway Access: Easy access to:

I-57 only 7.3 miles east I-55 only 13.5 miles west I-80 only 14.6 miles north I-355 only 15.4 miles north Rt. 53 only 8.9 miles west Rt. 45 only 4 miles east

Road Type: Asphalt blacktop roads

Property Visibility: Excellent corner location with current traffic counts of 5200 on W. Peotone road and 1350 S. Cedar

road.

Largest Nearby Street: Wilmington - Peotone road

LAND RELATED

Lot Frontage (Feet): Approximately 1294 feet on Wilmington-Peotone road

Approximately 887 feet on Cedar road.

Buildings:No BuildingsZoning Description:AgricultureTopography:Gently rolling

FINANCIALS

Finance Data Year: 2014 taxes paid in 2015

Real Estate Taxes: The total tax bill was \$519 or \$14.80 per acre

Investment Amount: Sellers are asking \$25,000 per acre for a total investment of \$875,000.

LOCATION

County: Will County Illinois





AERIAL MAP OF THE 35 ACRE QUIGLEY DEVELOPMENT SITE, WILTON TOWNSHIP WILL COUNTY







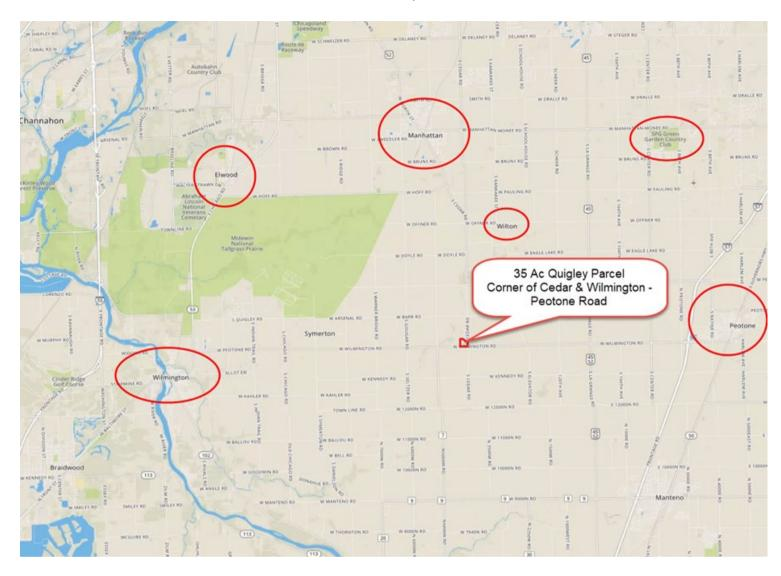
AERIAL MAP 2 OF THE 35 ACRE QUIGLEY DEVELOPMENT SITE, WILTON TOWNSHIP WILL COUNTY







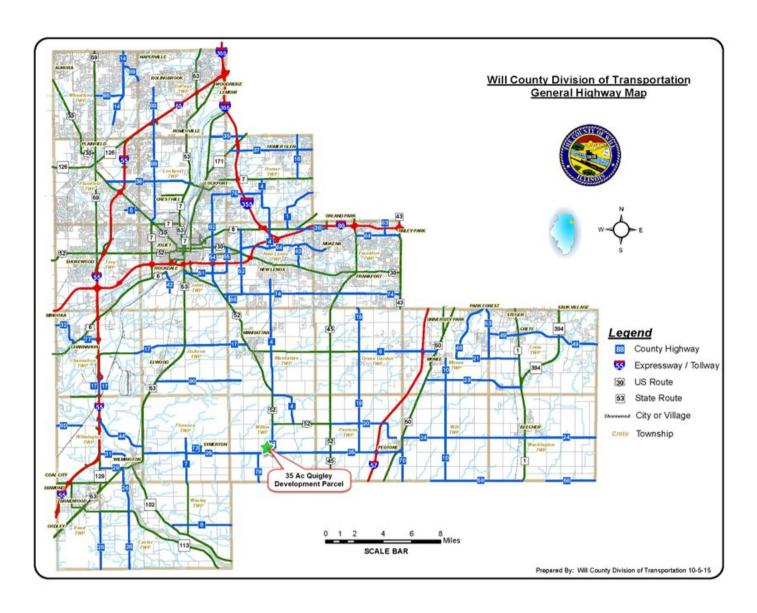
ROAD MAP OF QUIGLEY 35 ACRE DEVELOPMENT SITE, WILTON TOWNSHIP WILL COUNTY





www.bigfarms.com

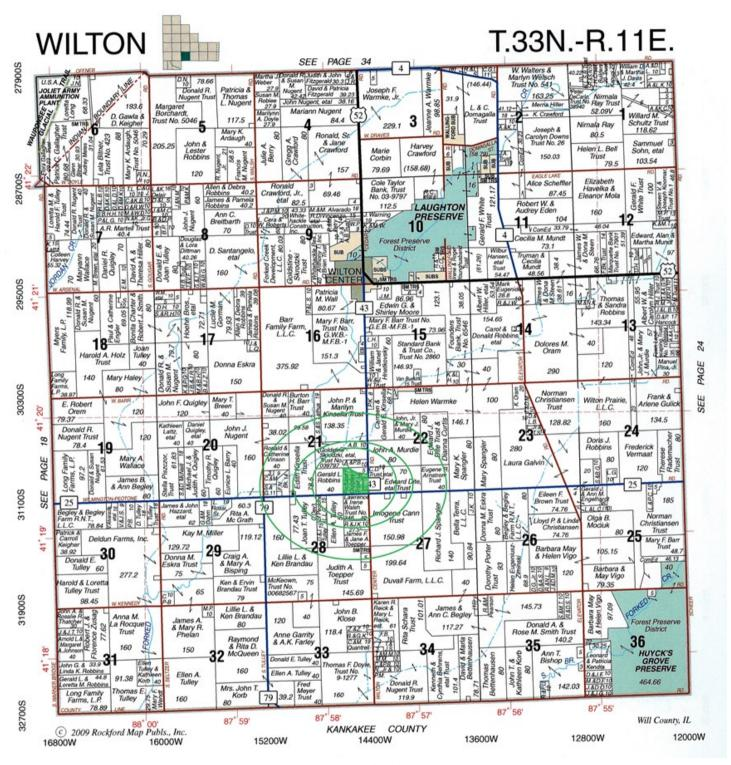
WILL COUNTY HIGHWAY MAP







PLAT MAP OF 35 ACRES WILTON TWP., WILL COUNTY



Plat Map reprinted with permission of Rockford Map Publishers, Inc.

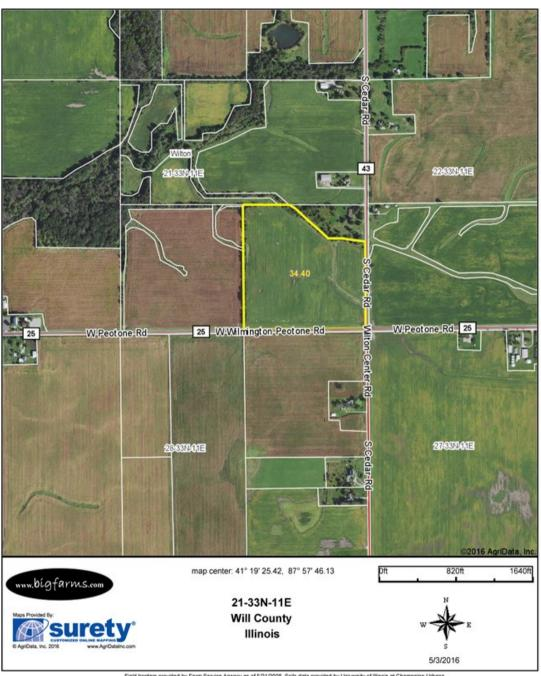


Douglas W. Deininger, ALC Phone: 1-815-439-9245 doug@deininger-land.com



FSA MAP OF WILTON TOWNSHIP 35 ACRES

Aerial Map



Field borders provided by Farm Service Agency as of 5/21/2008. Soils data provided by University of Illinois at Champaign-Urbana.

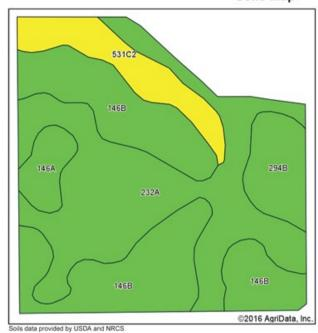


Douglas W. Deininger, ALC Phone: 1-815-439-9245 doug@deininger-land.com



SOIL MAP OF 35 ACRE QUIGLEY DEVELOPMENT SITE, WILTON TOWNSHIP WILL COUNTY

Soils Map





County: Will Location: 21-33N-11E Township: Wilton Acres: 34.4 5/3/2016 Date:







Code	Soil Description	Acres	Percent of field	II. State Productivity Index Legend		Soybeans Bu/A	Crop productivity index for optimum management
232A	Ashkum silty clay loam, 0 to 2 percent slopes	13.98	40.6%	,	170	56	127
**146B	Elliott silt loam, 2 to 4 percent slopes	12.66	36.8%		**166	**54	**124
**531C2	Markham silt loam, 4 to 6 percent slopes, eroded	3.53	10.3%		**147	**48	**108
**294B	Symerton silt loam, 2 to 5 percent slopes	2.71	7.9%		**177	**55	**130
146A	Elliott silt loam, 0 to 2 percent slopes	1.52	4.4%		168	55	125
Weighted Average					166.6	54.3	124.1

Area Symbol: IL197, Soil Area Version: 10

Table: Optimum Crop Productivity Ratings for Illinois Soil by K.R. Olson and J.M. Lang, Office of Research, ACES, University of Illinois at

Champaign-Urbana. Version: 1/2/2012 Amended Table S2 B811
Crop yields and productivity indices for optimum management (B811) are maintained at the following NRES web site: https://www.ideals.illinois.edu/handle/2142/1027/
** Indexes adjusted for slope and erosion according to Bulletin 811 Table S3

Soils data provided by USDA and NRCS. Soils data provided by University of Illinois at Champaign-Urbana.

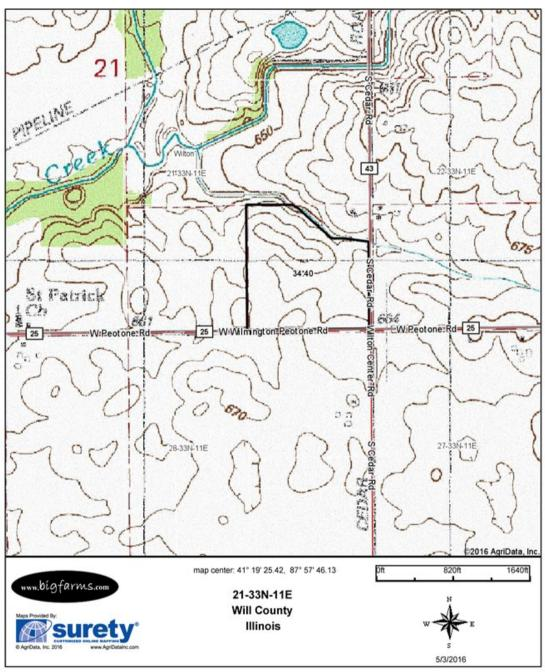
*c: Using Capabilities Class Dominant Condition Aggregation Method





TOPOGRAPHICAL MAP OF QUIGLEY DEVELOPMENT LAND, WILTON TOWNSHIP

Topography Map



Field borders provided by Farm Service Agency as of 5/21/2008. Soils data provided by University of Illinois at Champaign-Urbana.



Douglas W. Deininger, ALC Phone: 1-815-439-9245 doug@deininger-land.com



DOUGLAS W. DEININGER, ALC PROFESSIONAL BIOGRAPHY

As a member of the Illinois Farm and Land Brokers Chapter of the Realtors Land Institute, he was elected state President in 2000. In 2008 he acquired his Accredited Land Consultant accreditation (ALC) and also the Chapter awarded Mr. Deininger the Land Broker of the year award.

Doug has been a speaker at numerous Farmland Seminars sharing his expertise on farm land values, leasing, and 1031 like kind exchanges.

He has been a licensed farm real estate broker in Illinois for over 30 years. Throughout his career Mr. Deininger has sold or acquired approximately 100 million dollars in farm real estate. He has a genuine interest in finding the best possible solution for his clients.



AGENCY DISCLOSURE

Goodwin & Associates Real Estate, LLC has previously entered into an agreement with a client to provide certain real estate Illinois brokerage services through a Broker Associate who acts as that client's designated agent. As a result, **Broker Associate will not be acting as your agent but as agent of the seller**.

DISCLAIMER

These materials were prepared by Goodwin & Associates Real Estate, LLC, and contain selected information pertaining to the Property, and do not purport to be all-inclusive or to contain all of the information which prospective investors or users may desire. Additional information and an opportunity to inspect the Property will be made available upon request. Neither the Owner nor Goodwin & Associates Real Estate, LLC, nor any of their respective directors, officers, employees, shareholders or affiliates have made any representation or warranty, express or implied, as to the accuracy or completeness of this Presentation of any of its contents, and no legal commitment or obligation shall arise by reason of the Presentation or its contents. While we obtained the information above from sources we believe to be reliable, we have not verified the occupancy and make no guaranty, warranty or representation about it. It is submitted subject to the possibility of errors, corrections, change of price, or withdrawal without notice. If we have included projections, opinions, assumptions, or estimates they are for the purpose of example only, and may not represent current or future performance of the property. You, your tax, and legal advisers should conduct your own investigations of the property and the transaction.

